




Fairmount Ave.

Site Plan



34th Street



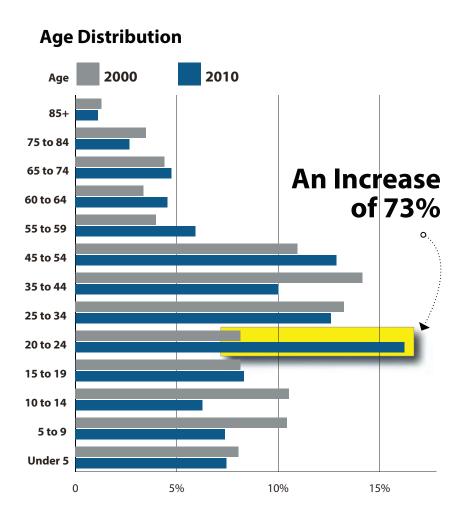
Mantua Ave.

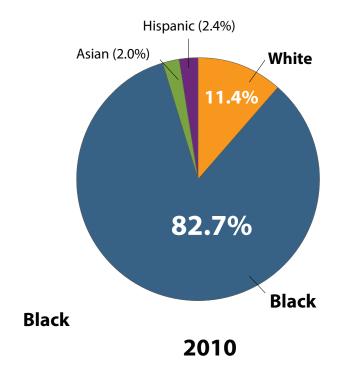


EXISTING CONDITIONS

Less children, a growing number of adults and seniors


In 2010, Mantua had less children, a growing number of adults and seniors, and a significant growth in the number of young adults, reflecting a growing number of university students who have established residence in Mantua in recent years.





Source: 2000 and 2010 U.S. Census

Source: "We are Mantua"; http://planphilly.com/uploads/media_items/mantua-transformation-plan-1.original.pdf



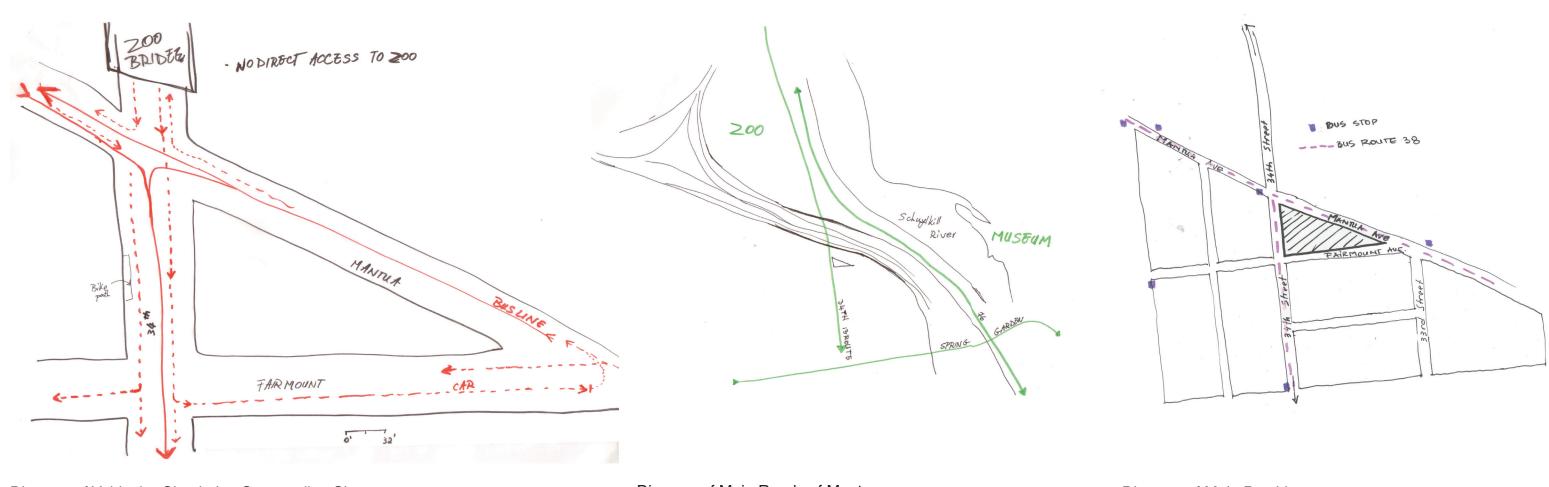
DEMOGRAPHICS

CIRCULATION

- Point of major traffic around site
- Mix of one way and two way streets creates dangerous crossings to central site
- Site located in center of vehicle movement
- Poor access through public transportation

DESIGN DECISIONS

- temporary closure of either street when needed for events
- slowing down traffic by adding stop signs and narrowing corners at intersection



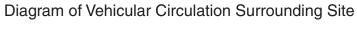
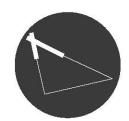
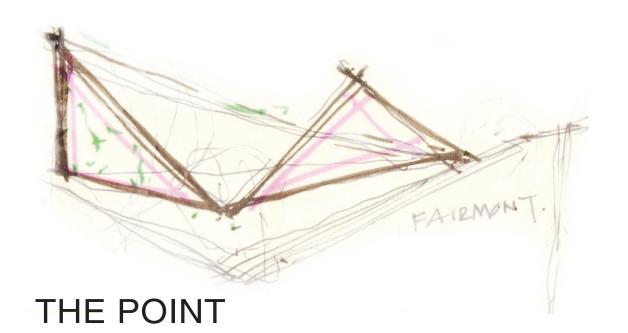


Diagram of Main Roads of Mantua

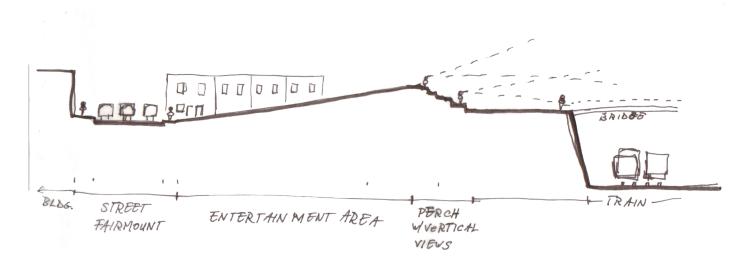
Diagram of Main Bus Line



PROCESS

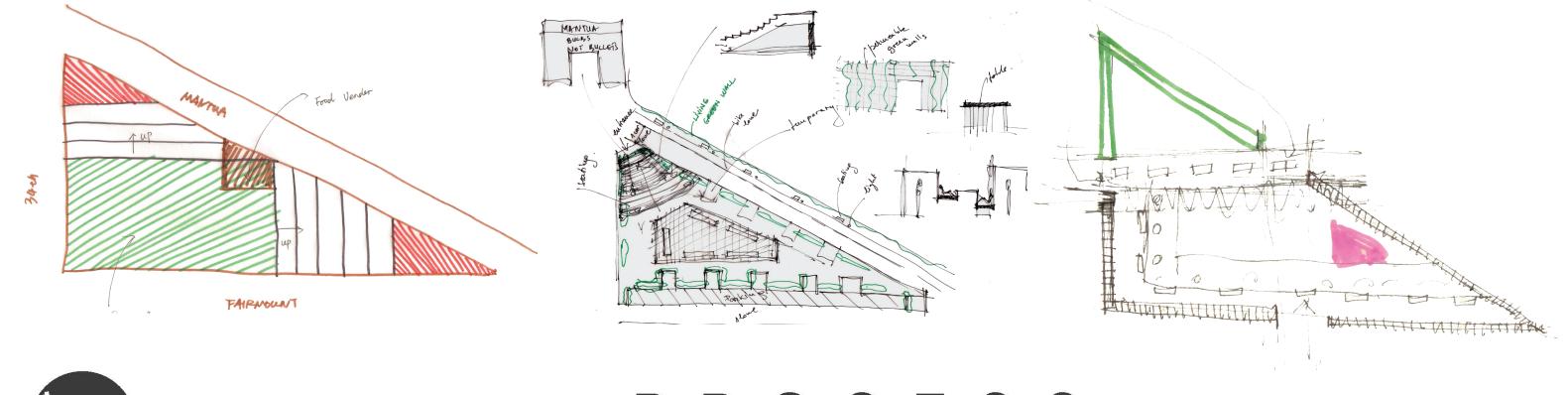


- A clear, welcoming gateway into Mantua
- High landmark seen from afar
- Escaping the city to enjoy the vistas



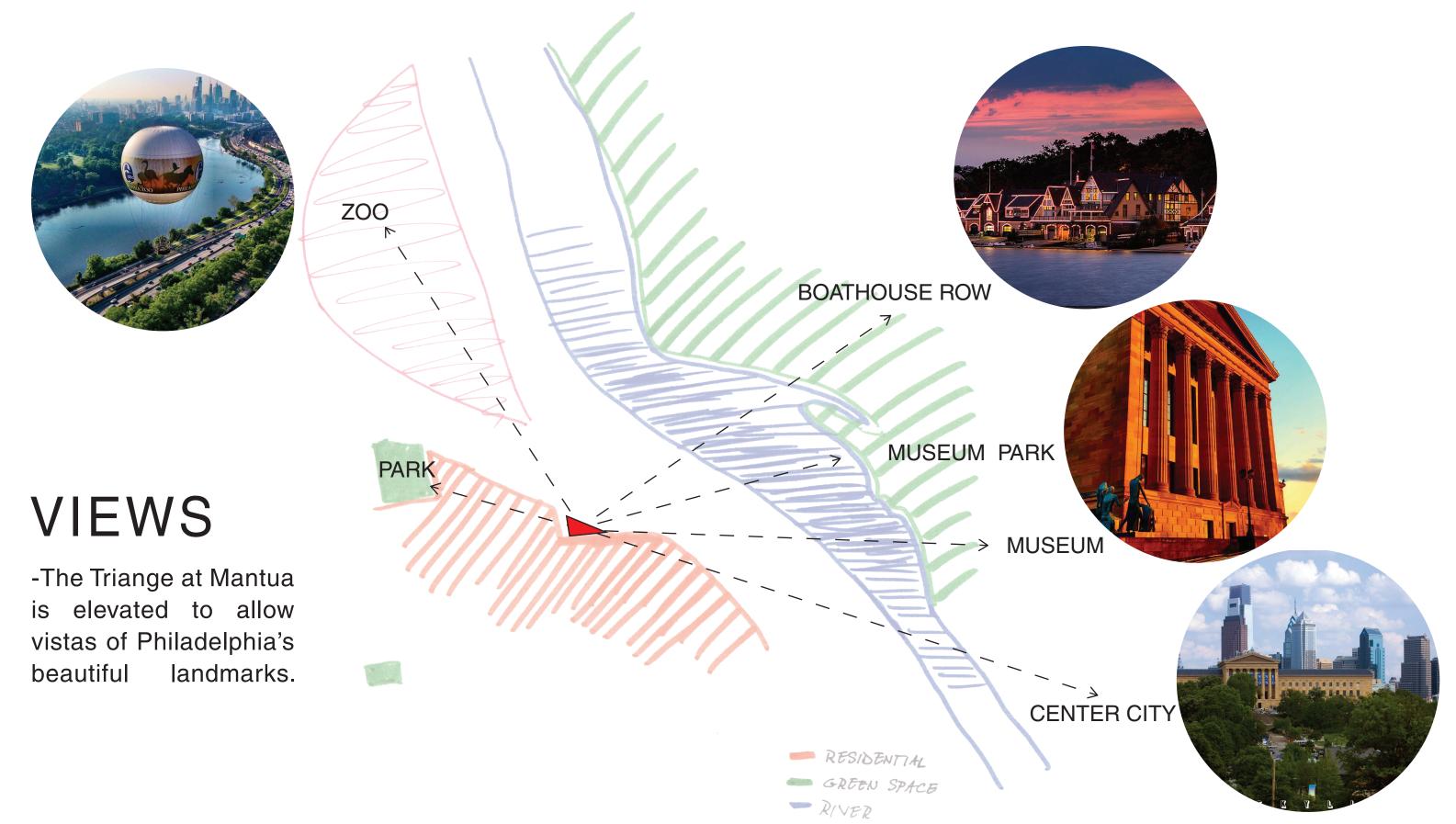
DESIGN DECISIONS

- Signage of "Welcome to Mantua" facing the street
- Gradual change in elevation leading towards a peak
- Street side covering for a bus stop from the landmass





PROCESS





PROCESS







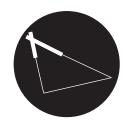




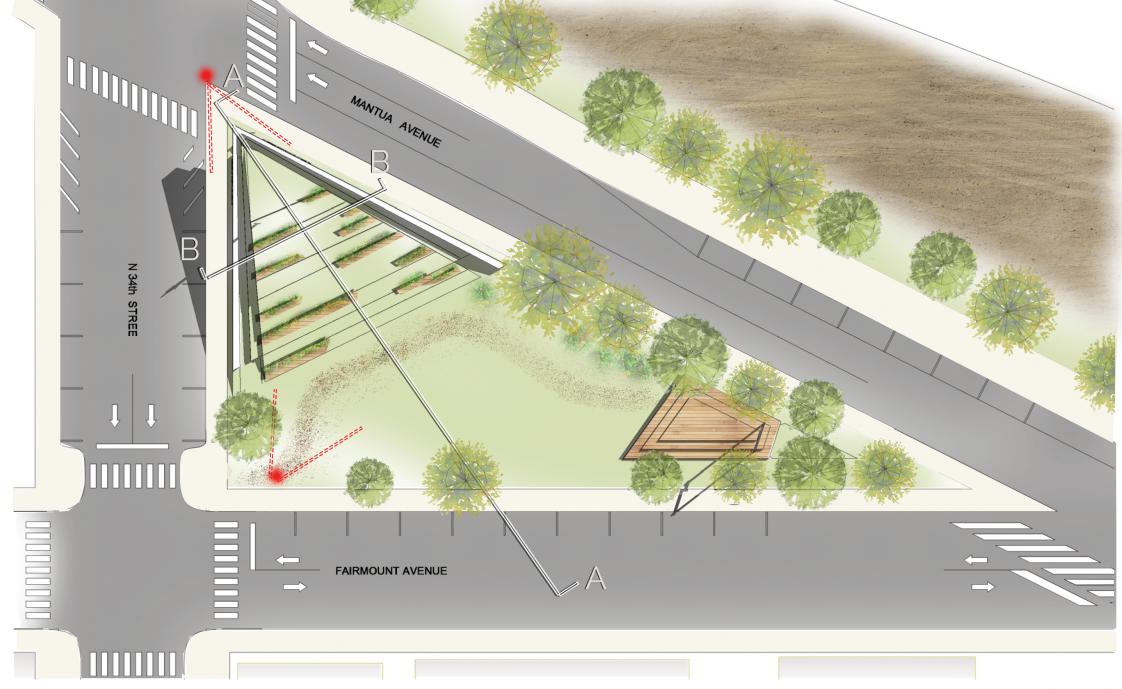








INSPIRATION IMAGES








SCALE: 1/32"=1'-0"

SITE PLAN



SECTION AA SCALE: 1/16" = 1'-0"



SECTION BB SCALE: 1/8" = 1'-0"



SECTION





GATEWAY PERSPECTIVE





PARK ENTRANCE VIEW